

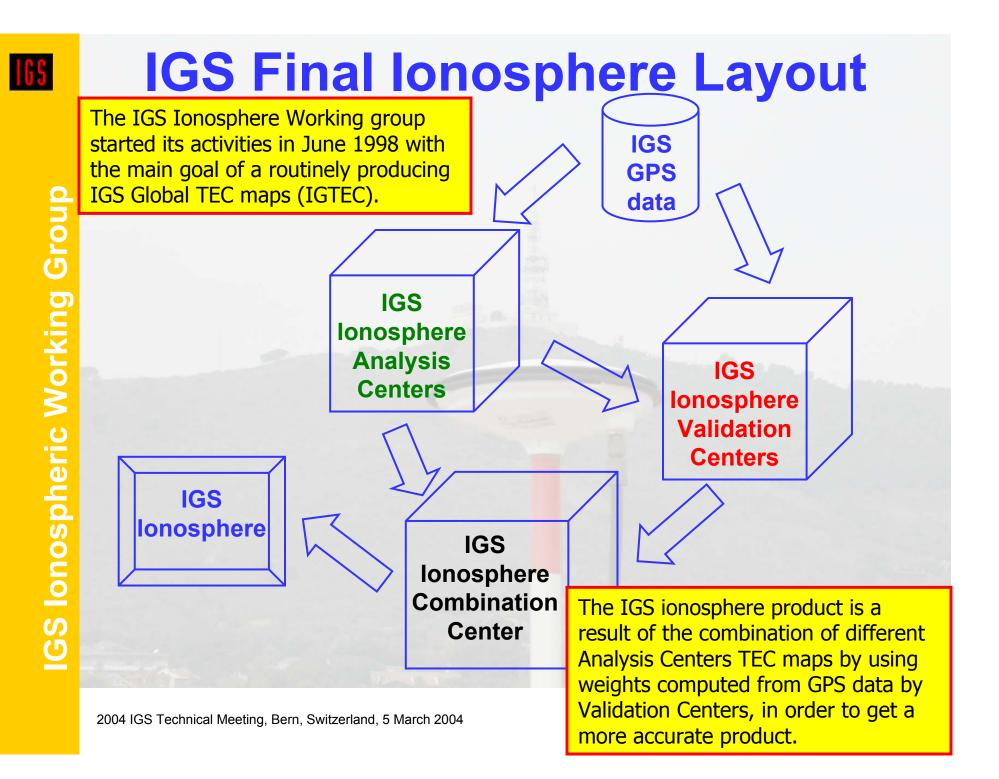
S Ionospheric Working Group

## IGS Ionosphere WG Status Report: Performance of IGS Ionosphere TEC Maps -Position Paper-

Manuel Hernández-Pajares, on behalf of the IGS lonosphere WG. Research group of Astronomy and Geomatics, Technical University of Catalonia (gAGE/UPC) Barcelona, Spain (e-mail: manuel@mat.upc.es) **GS Ionospheric Working Group** 

## Outline

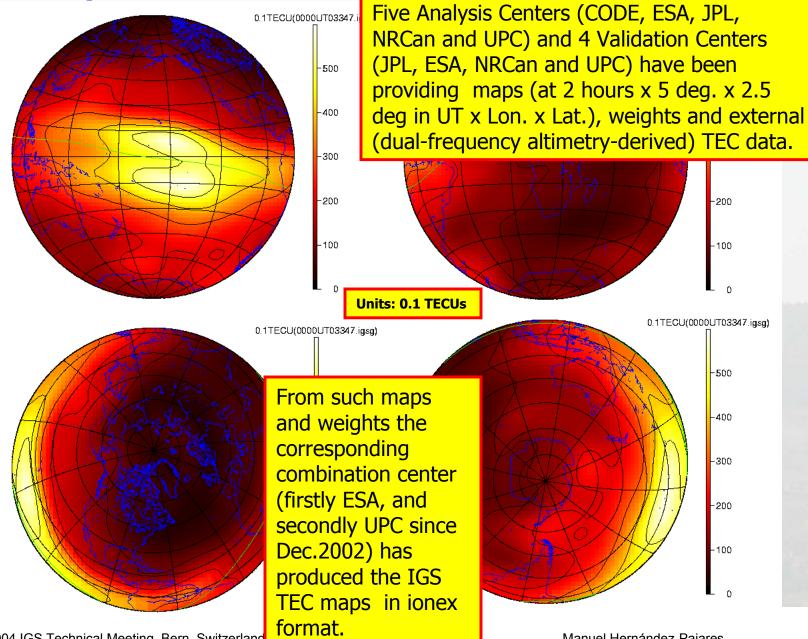
•The IGS Ionosphere WG and the Final product. •First results of the IGS rapid ionospheric product in testing period. •Alternative weighting schemes in the combination of IAAC TEC maps. Conclusions and Some recommendations.



#### Example of IGS Final TEC map: 2003-347-00UT

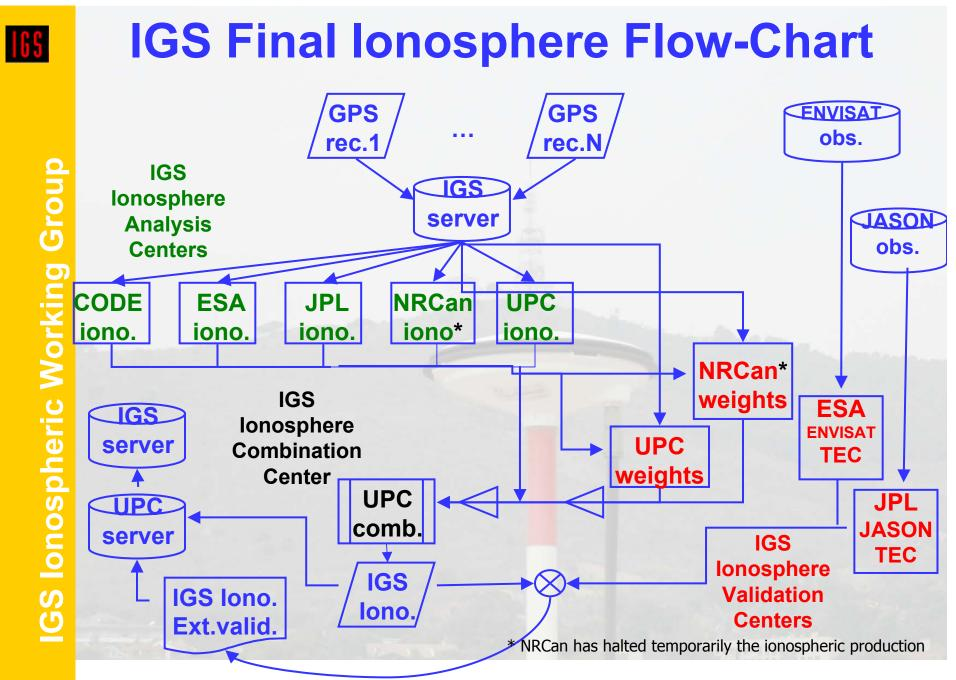


IGS



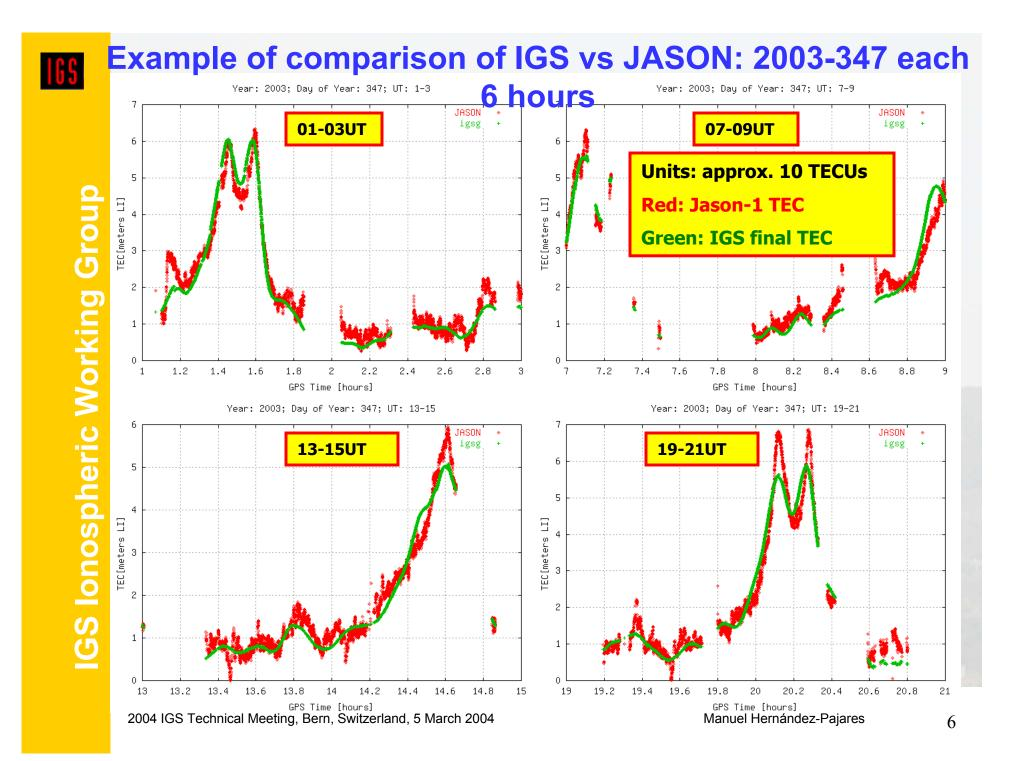
2004 IGS Technical Meeting, Bern, Switzerland

Manuel Hernández-Pajares



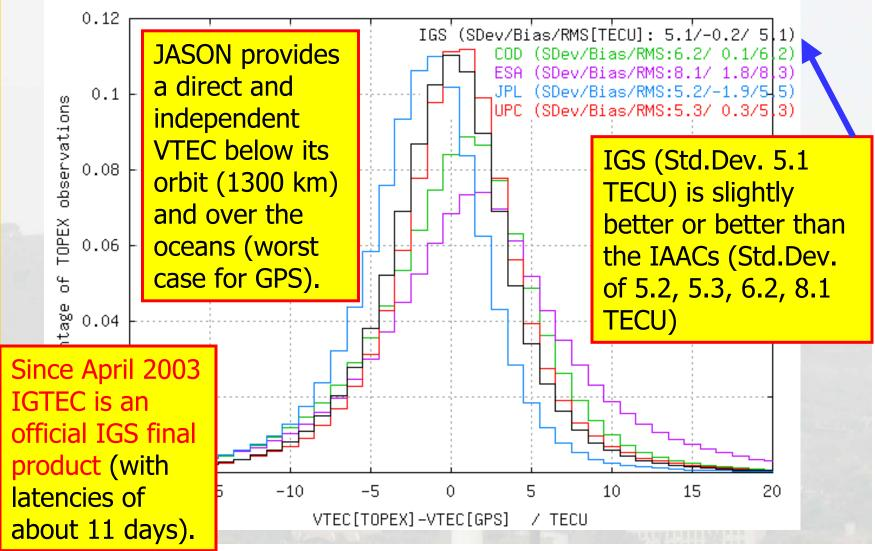
2004 IGS Technical Meeting, Bern, Switzerland, 5 March 2004

Manuel Hernández-Pajares



## Final IGS TEC vs. JASON TEC

GPS vs JASON TEC, 2002 December 15 - 2003 December 13 (14,650,000 obs.)



2004 IGS Technical Meeting, Bern, Switzerland, 5 March 2004

IGS

**GS lonospheric Working Group** 

Manuel Hernández-Pajares

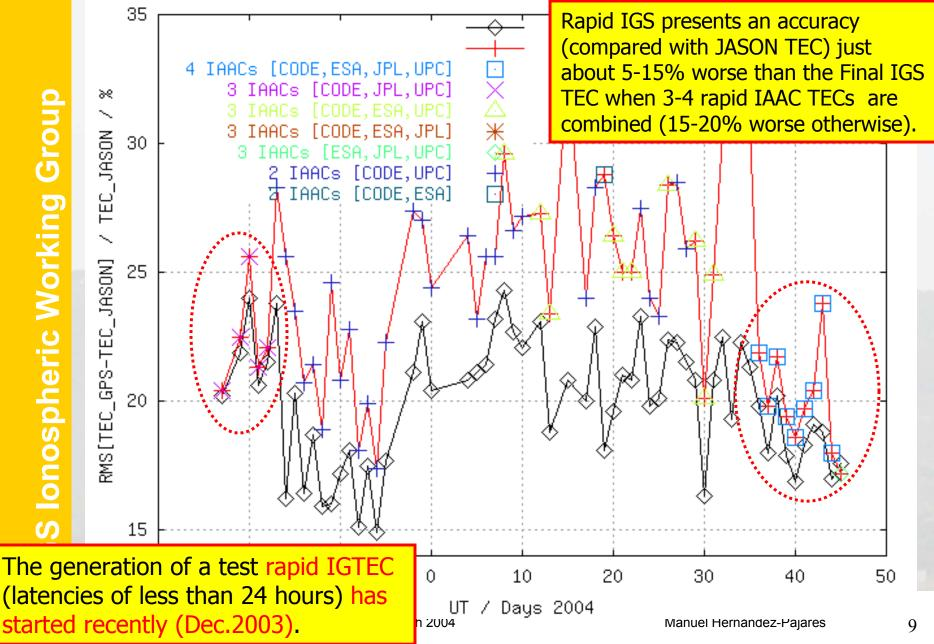
#### **Ap index vs. "Relative Error"** Ap Index UT 2003 / days Some of the error peaks in IGS (black line) IGSG CODG are related to the high Ap values (such as EMRIG ESAG ~ JPLIG the days 2003 302-304 large geomagnetic - TEC[GPS] storm), due to the maps time downdating to 2 hours. Otherwise 15-25% "relative TEC [ JASON] error" over the oceans. Error Relative B

UT / Days 2003

**IGS Ionospheric Working Group** 

## Rapid vs Final IGS TEC "Rel.Error"

**I6**5

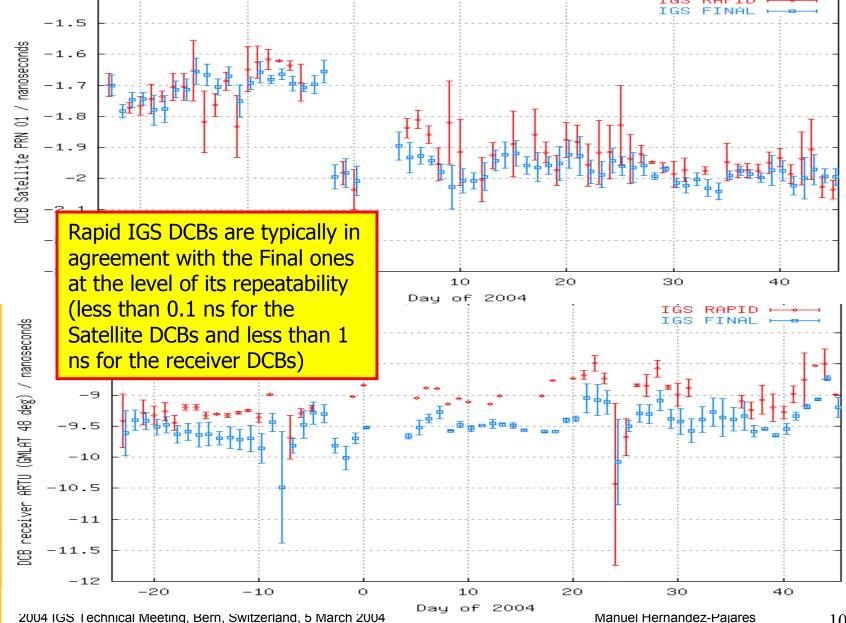


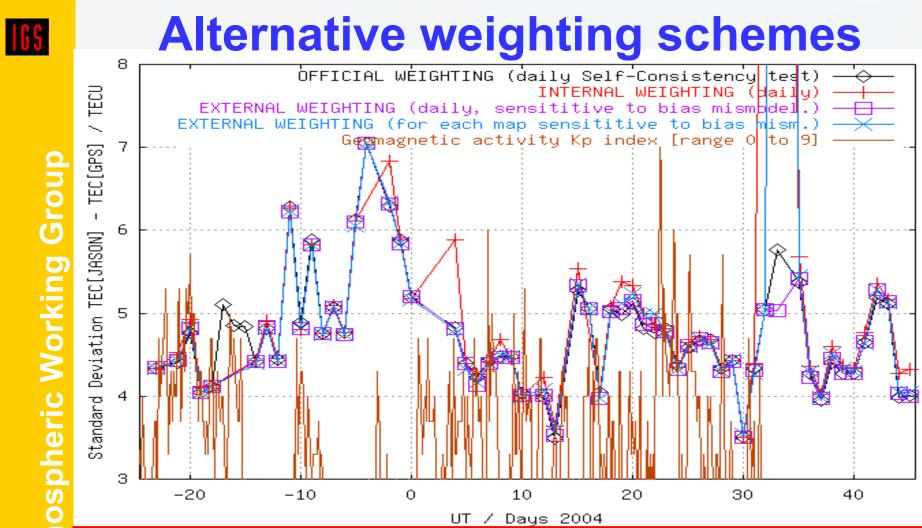


IGS Ionospheric Working Group

-1.4

#### **Rapid vs Final IGS DCBs** IGS RAPID





•The performance between daily weighting (magenta squares) and independent map weighting (blue crosses) are very similar, including geomagnetic activity periods (days -23 to -19 and 22 to 28, 2004).

•The performance of the official weighting algorithm (bias insensitive) is very similar to that using a bias-sensitive weighting algorithm (truth: STEC referred to the max. elevation ray STEC, both observed).

•It is confirmed the best performance of external weighting strategies (presently used), compared with the internal weighting, from the deviates to the plain mean of IAAC TEC maps (red crosses).

**Ionospheric Working Group** S

#### IGS

## Conclusions

•After several improvements performed in the IAACs and IGS Ionosphere Map combination algorithms in 2003, the IGS final combination of TEC maps shows a good performance that is slightly better or even better than the individual IAAC maps, that justified our efforts to start producing the final iono product in April 2003.

•The rapid IGS TEC maps generation started, in testing mode, in December 2003 (latency less than 24 hours, as opposed to 11 days of the final product). The first maps (and DCBs) show a good accuracy (about 10% worse than the final maps) when 3-4 rapid IAACs TEC maps are combined.

•Regarding alternative weighting strategies:

The performance of the official weighting algorithm (bias insensitive) is similar to that using a bias-sensitive algorithm.
 It is confirmed the best performance of external weighting strategies (presently used), compared with the internal weighting.
 The performance between daily and independent map weighting seems very similar, including geomagnetic activity periods.



# Final lonosphere product use (2003, from cddisa)

•453 distinct IPs (hosts) downloaded IONEX files in 2003.

•154,000 files donwloaded.

•29 countries.

•Top "Non-IAAC" users (60% of files donwloaded from them, E=Education, C=Commercial, G=Government, N=Network):

APL, US (E), TU, Vienna, Austria (E), NAO, Japan (E), CRL, Japan (G), CABLESPEED, U.S. (C/N), ENST-BRETAGNE, France (E), UWM, Poland (E), WAT, Poland (E), U.TRIESTE, Italy (E), NRAO, U.S. (E), STATE OF TENESSEE, U.S. (G), IGN, France (G), ISP, Russia (N), ALCATEL, France (C), ISP, S.Korea (N), U.MUNICH, Germany (E).
68% files donwloaded from "Non-IAAC" users.

#### Some recommendations (updated from the splinter meeting)

•The use of the final IGS product is quite large. However for the rapid product, started in Dec.2003, very few downloads are registered from its temporarily server at UPC. In this context to promote its use, the next actions items have been adopted:

1.To send a new e-mail to the IGS e-mail list announcing the rapid product.

2. Moving the igs-iono e-mailing list to igscb.

3. Moving rapid product server from UPC to CDDISA.

•After receiving inputs from VLBI, Altimeter and Timing users, it has been decided:

1.To maintain the present generation of both final and rapid IGS TEC maps. 2.To include the list of GPS receivers used for timing in the list of IAAC used stations to compute the ionospheric product, in order to ensure IGS DCB estimations for such receivers.

•There has not been consensus between the IAACs on increasing the temporal, spatial resolution/densification of the present ionospheric products.

IGS Final Ionosphere ionex files at <a href="mailto:ftp://cddisa.gsfc.nasa.gov/gps/products/ionex/">ftp://cddisa.gsfc.nasa.gov/gps/products/ionex/</a>

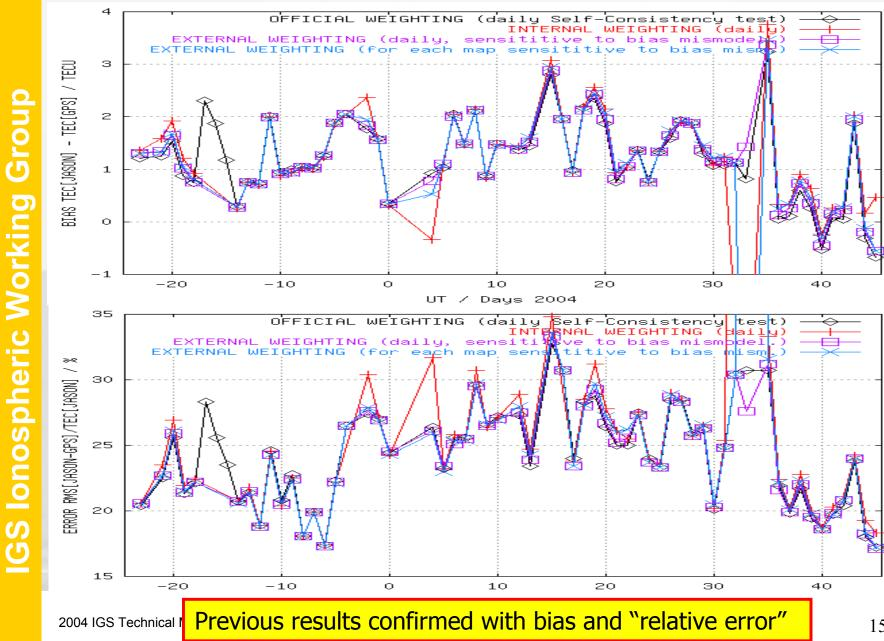
IGS Ionosphere WG download links at : http://gage152.upc.es/~ionex3/igs\_iono/igs\_iono.html

2004 IGS Technical Meeting, Ber

You can find more details at the Position Paper.

IGS

## **Alternative weighting schemes (2)**



IGS

#### IGS

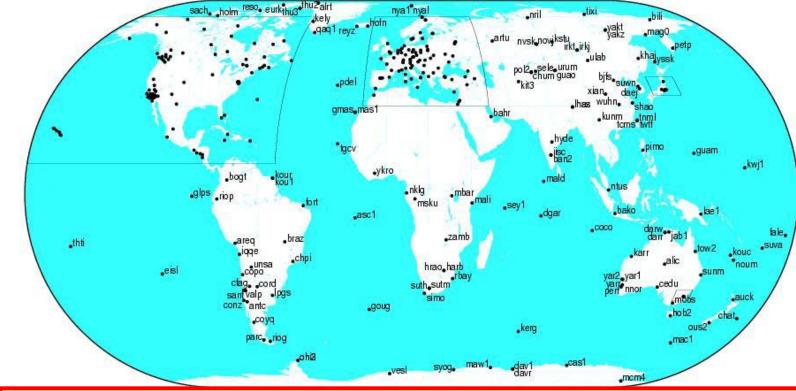
# **IGS Ionosphere WG**

- The IGS Ionosphere Working group started its activities in June 1998 with the main goal of a routinely producing IGS Global TEC maps (IGTEC).
- •The IGS ionosphere product is a result of the combination of different Analysis Centers TEC maps by using weights computed from GPS data by Validation Centers, in order to get a more accurate product.
- •Five Analysis Centers (CODE, ESA, JPL, NRCan and UPC) and 3 Validation Centers (JPL, NRCan and UPC) have been providing maps (at 2 hours x 5 deg. x 2.5 deg in UT x Lon. x Lat.), weights and external (dual-frequency altimetry-derived) TEC data.
- •From such maps and weights the corresponding combination center (firstly ESA, and secondly UPC since Dec.2002) has produced the IGTEC in a standard ionex format.

•Since April 1st 2003 IGTEC is an official IGS final product (with latencies of about 11 days).

•The generation of a test rapid IGTEC (latencies of less than 24 hours) has started recently (mid December 2003).

## International GPS Service, IGS



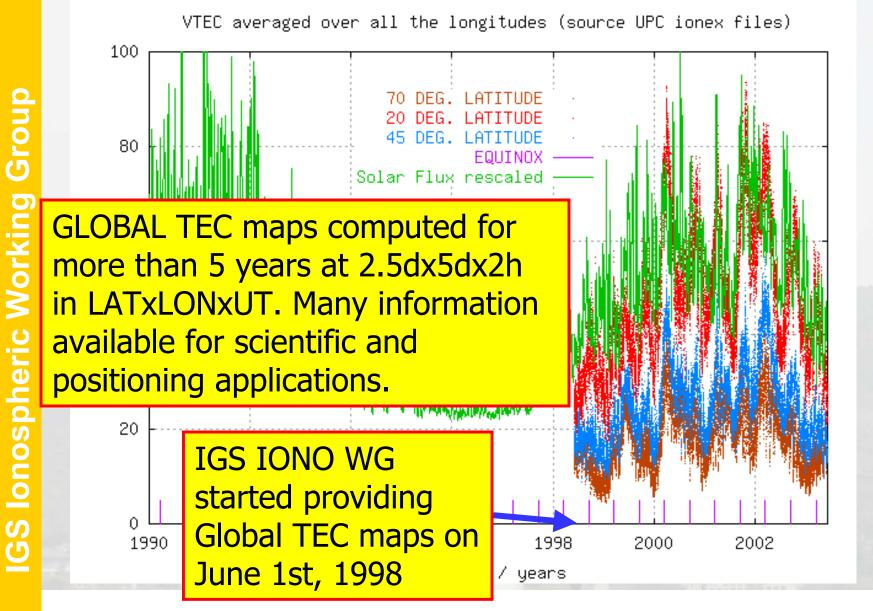
IGS directly manages more than about 350 permanent GPS stations, observing some 4-10 satellites at 30 sec rate: more than 250,000 STEC worldwide observations/hour

IGS

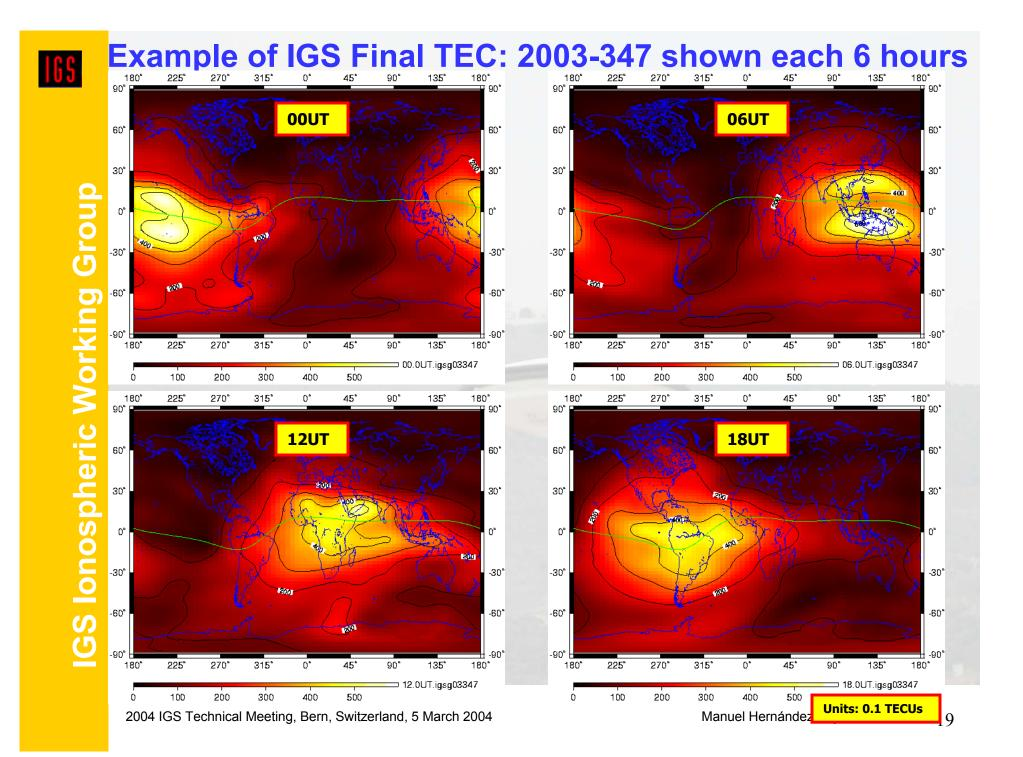
**GS lonospheric Working Group** 

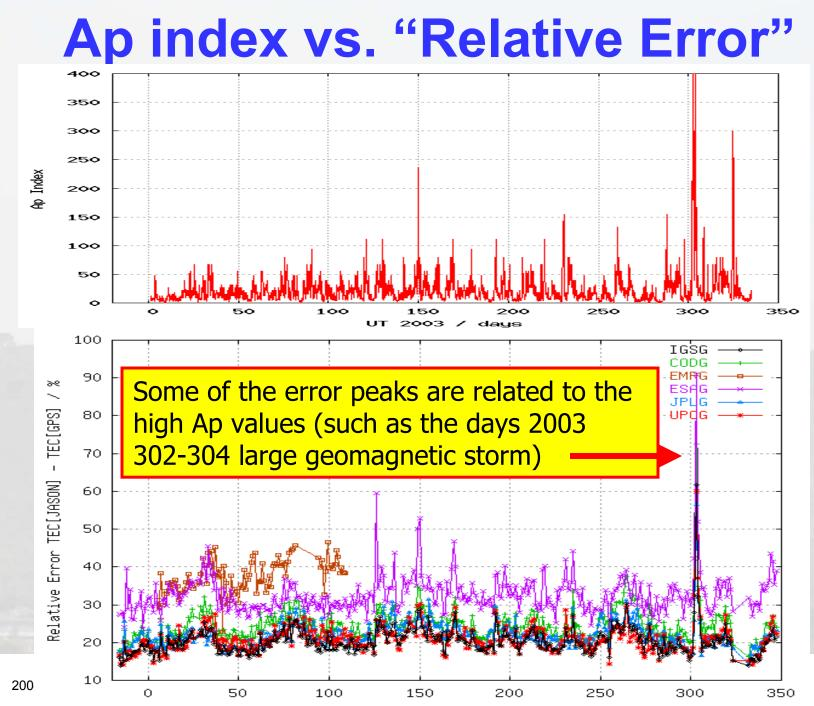
GMT

#### Global TEC computed each 2 hours for 5 years



IGS



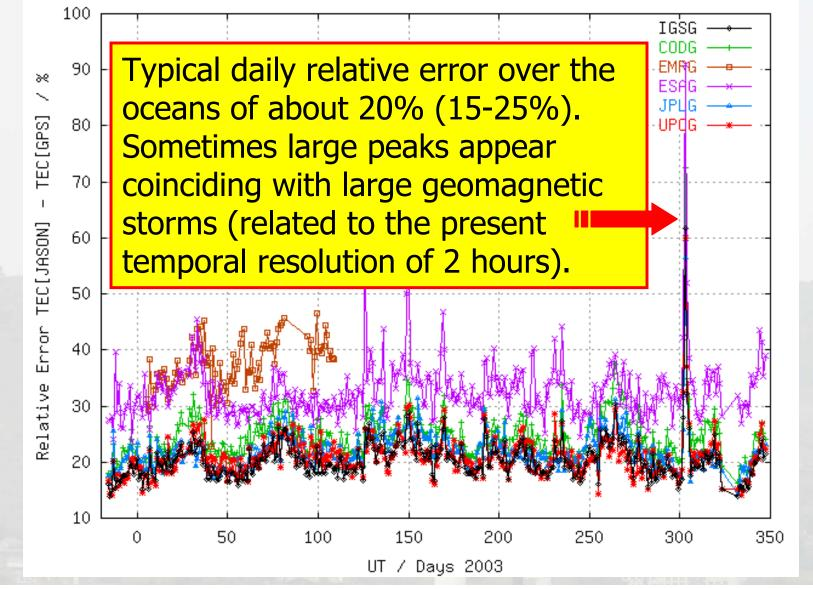


UT / Days 2003

20

**IGS Ionospheric Working Group** 

## "Relative Error" vs. JASON (daily)



2004 IGS Technical Meeting, Bern, Switzerland, 5 March 2004

IGS

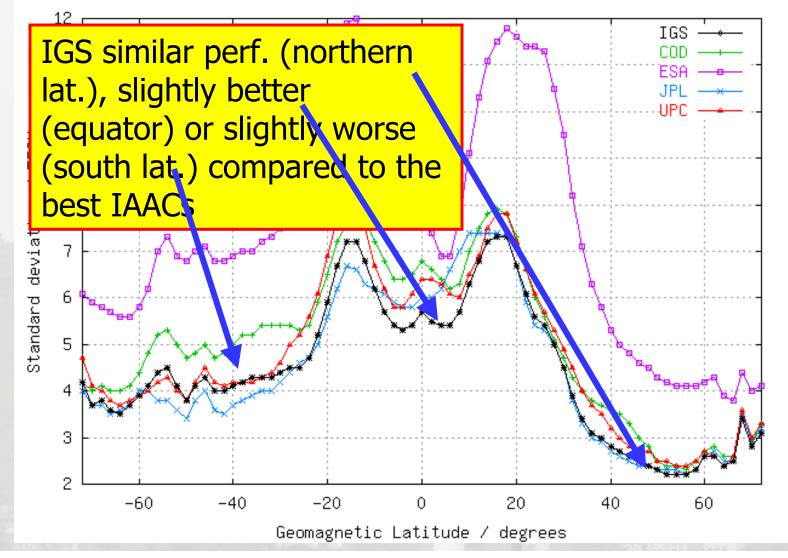
**IGS Ionospheric Working Group** 



**IGS Ionospheric Working Group** 

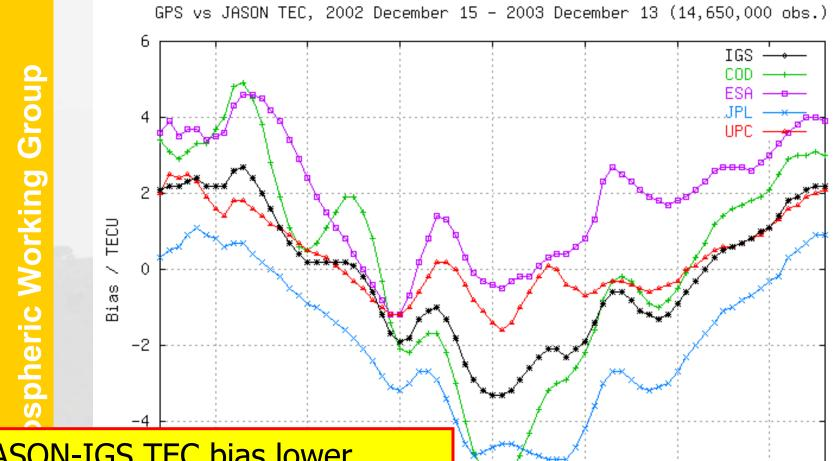
## Std.Dev vs. JASON (gmag.lat.)

GPS vs JASON TEC, 2002 December 15 - 2003 December 13 (14,650,000 obs.)



2004 IGS Technical Meeting, Bern, Switzerland, 5 March 2004

## Bias vs. JASON (gmag.lat.)



JASON-IGS TEC bias lower about 5 TECU around the equator is compatible with the plasmaspheric component. The absolute bias ref. is still unclear

IGS

60

40

20

Latitude / degrees

Û,

## "Rel. error" vs. JASON(gm.lat.)

GPS vs JASON TEC, 2002 December 15 - 2003 December 13 (14,650,000 obs.) 50 IGS IGS "Relative error" over the oceans: COD 45 • <15% at North mid and 20-25% at [RMS/Mean\_VTEC] UPC South mid lat. 40 •< 20% at equatorial lat. 35 • 20-30% at high lat. 30 26 Error 25 Relative 20 15 10

**More performance details of the IGS final product** (satellite and receiver DCBs, double dif. STEC, latency, with different data scarcity): http://maite152.upc.es/~ionex3/doc/IGS\_IONO\_report\_April2003\_7.pdf

20

60

4∩

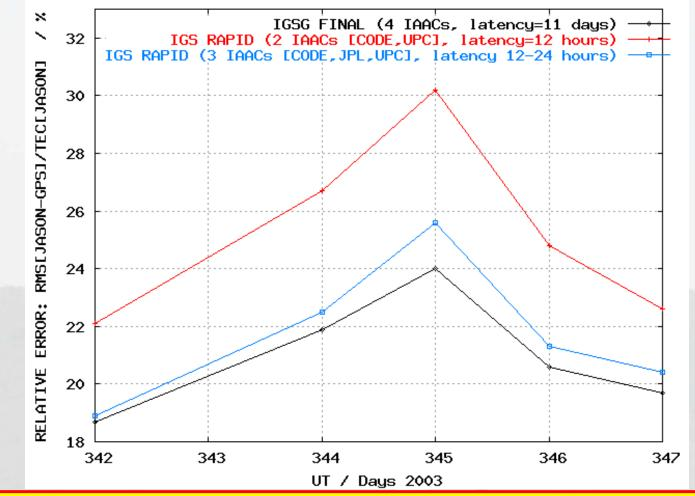
-20

**IGS Ionospheric Working Group** 

-60

IGS

#### **First results of the IGS Rapid Ionosphere**



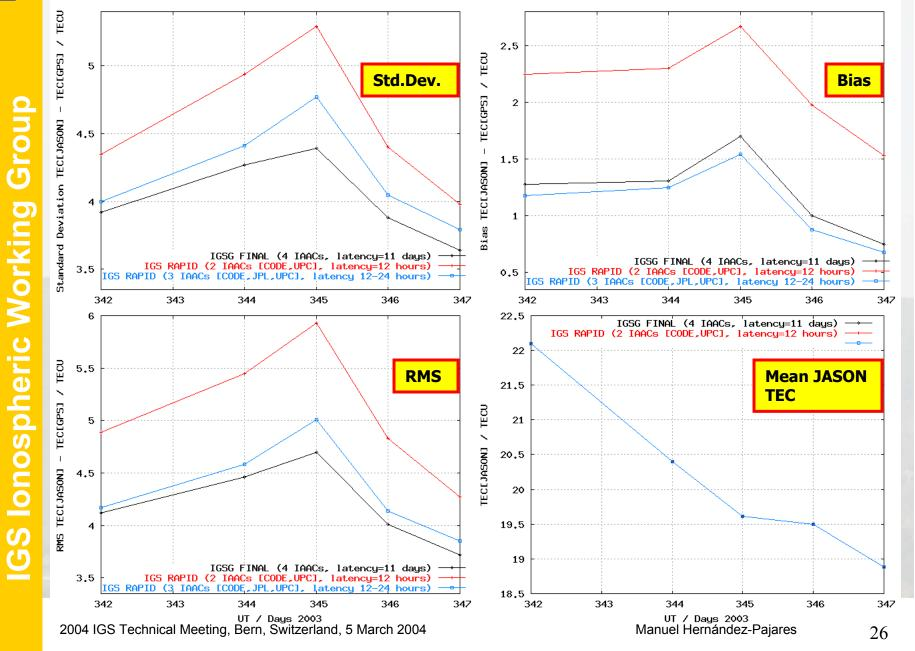
IGS rapid product (blue line) is just 2-5% worse than the final product (black line) during the 4 first common days of both products.

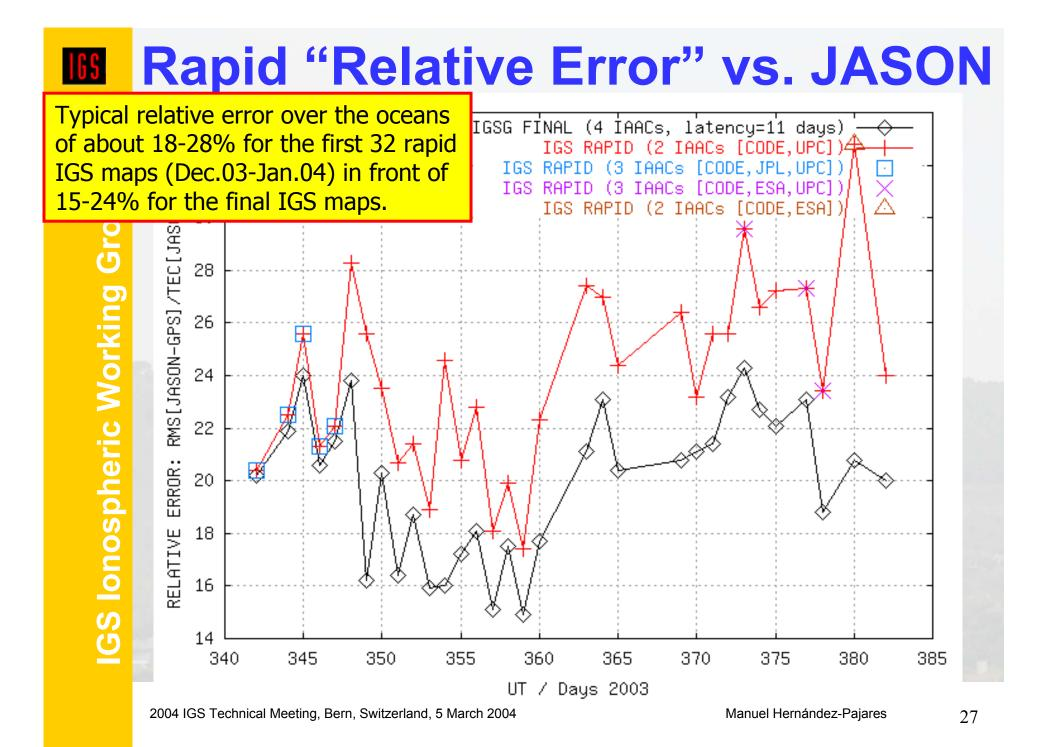
There is an improvement of about 15% (from about 26 to 22% of relative error) passing from Rapid IGS with two IAACs with a latency of 12 hours (red line) to 3 IAACs with a latency of 12-24 hours (blue line).

**IGS Ionospheric Working Group** 

#### First results of the IGS Rapid Ionosphere

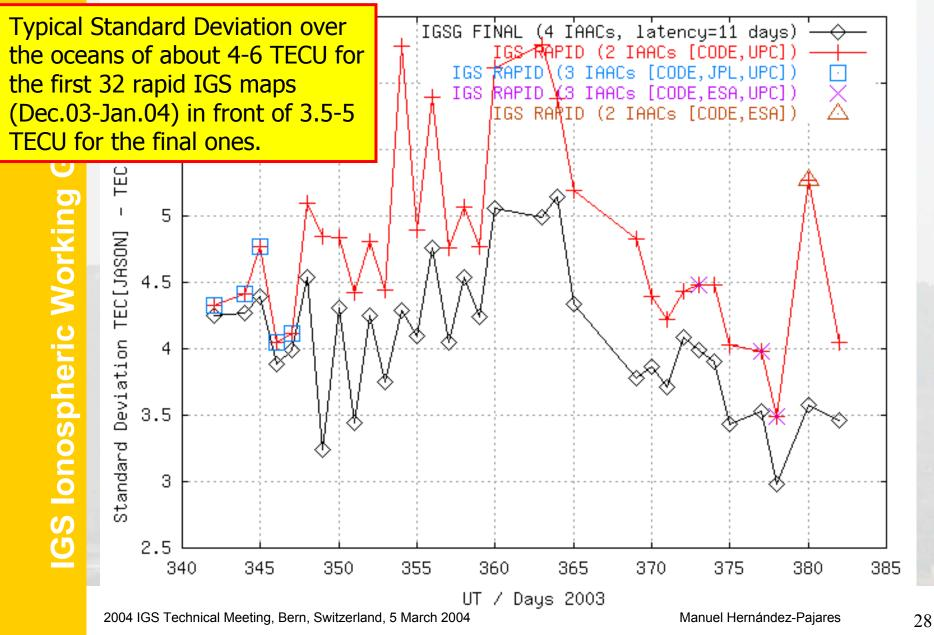
IGS





## Rapid Std. Dev. vs. JASON

IGS

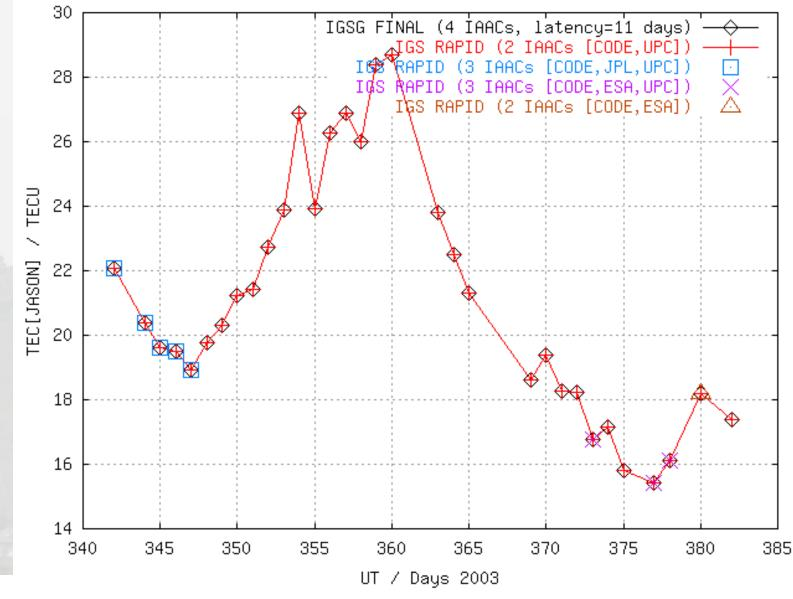


#### **Rapid Bias vs. JASON** IGS Typical Bias over the İGSG FINAL (4 IAACs, latency=11 days) oceans of about 0.5-2 IGS RAPID (2 IAACs [CODE, UPC]) IGS RAPID (3 IAACs [CODE, JPL, UPC]) TECU for the first 32 rapid IGS RAPID (3 IAACs [CODE,ESA,UPC]) IGS maps (Dec.03-Jan.04) IGS RAPID (2 IAACs [CODE, ESA]) in front of -0.5-1.5 TECU for the final ones. TEC [GPS] 1.5 **IGS Ionospheric Worki** 1 TEC [ JASON] 0.5 Bias 0 -0.5-1 340 345 350 355 360 365 370 375 380 385 UT / Days 2003

2004 IGS Technical Meeting, Bern, Switzerland, 5 March 2004

Manuel Hernández-Pajares





2004 IGS Technical Meeting, Bern, Switzerland, 5 March 2004

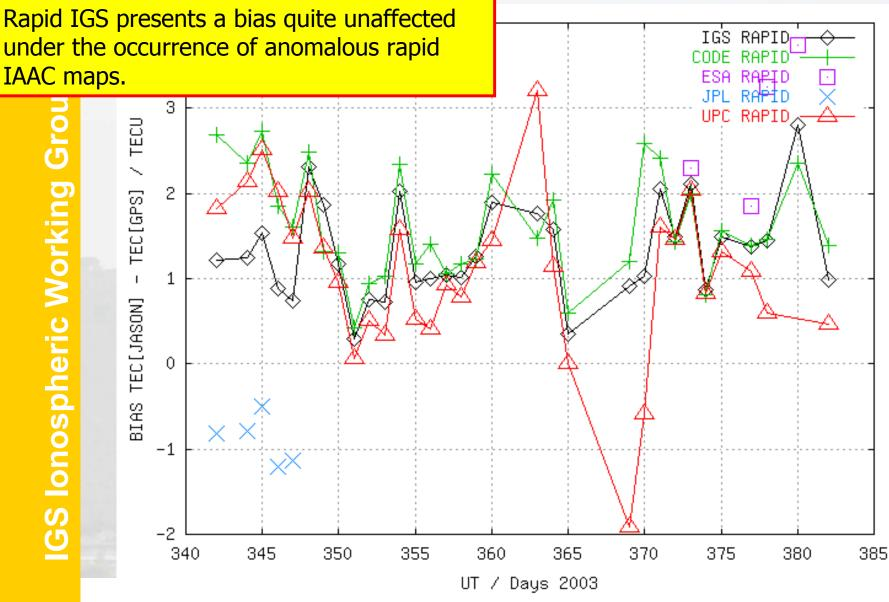
IGS

**IGS Ionospheric Working Group** 

Manuel Hernández-Pajares



## **Rapid Bias**



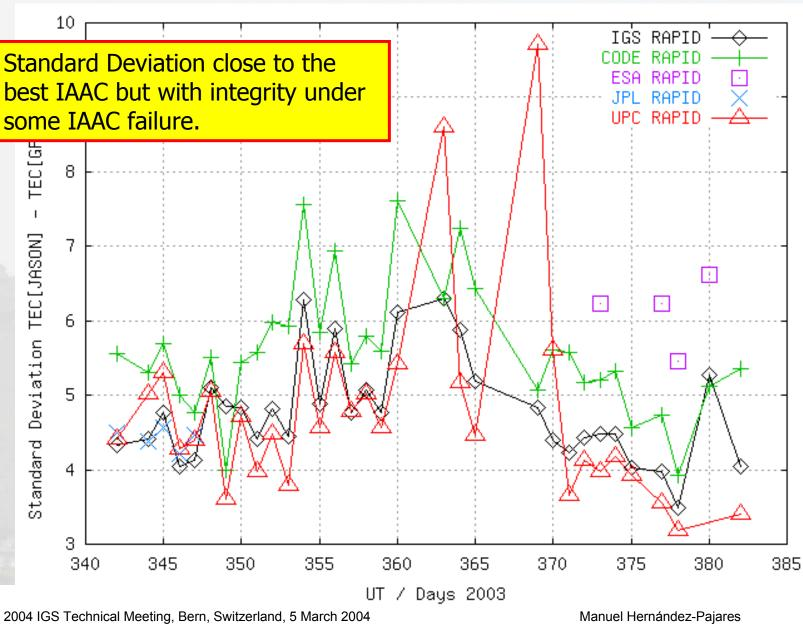
2004 IGS Technical Meeting, Bern, Switzerland, 5 March 2004

Manuel Hernández-Pajares

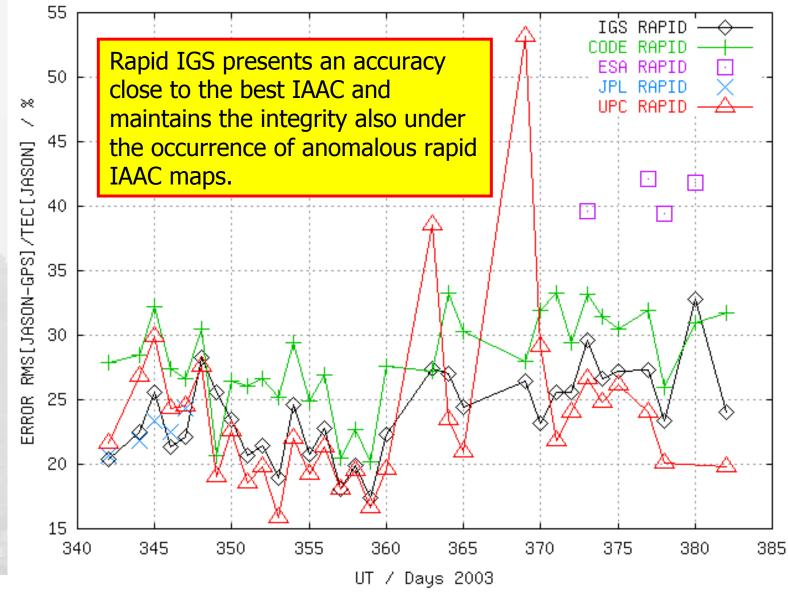


## Rapid Std.Dev.

IGS Ionospheric Working Group



## **Rapid IGS TEC "Relative Error"**



2004 IGS Technical Meeting, Bern, Switzerland, 5 March 2004

IGS

**IGS Ionospheric Working Group** 

Manuel Hernández-Pajares

### Std. Dev. vs JASON and # GPS Stations

